





COME EXPERIENCE THE ENCHANTMENT OF MALAYSIA'S IDYLLIC ISLANDS AND GOLDEN BEACHES

Malaysia, a land of friendly people and a nation blessed with natural wonders, welcomes you. Bordered by Thailand in the north and Singapore in the south, Malaysia also stretches across the northern tier of Borneo to form the states of Sabah and Sarawak.

With 4,800km of coastline, Malaysia boasts some of the most beautiful islands and beaches in Asia. Surrounded by the Straits of Malacca, the Andaman Sea, the South China Sea, the Sulu Sea and the Celebes Sea, the country has an amazing number of natural treasures that lay nestled in tranquil bays and coves.

Beneath the aquamarine waters are a fascinating world of corals and marine life waiting to be discovered.

Come and be mesmerised by these fabulous holiday retreats.









The island comprises a archipelago of 99 islands. Langkawi is a versatile holiday destination with world-class infrastructure and facilities - a modern international airport, excellent roads, stateof-the-art marinas, a wide range of accommodation options from budget hotels to award-winning luxurious resorts, superb golf courses and a host of recreational activities.

Visitors arriving by sea will disembark at the jetty in the main town of Kuah. Located southeast of the island, the town houses when approaching the island. According to local folklore, Langkawi derived its name from the eagle or helang (lang).

Langkawi's idyllic beaches are perfect settings for a fun-filled vacation. Tanjung Rhu Beach, 22 km north of Kuah, is fringed by casuarinas from where the beach gets its name. A perfect place for a picnic, this wide sandy beach offers unmatched pristine tranquility. The sunset here at dusk, in a blaze of orange and red, is a truly spectacular sight.







hopping. Kok Beach is the location of Telaga Harbour Park, a marina-cum-resort with ample facilities.

Chenang Beach is approximately 7km from Langkawi International Airport and is the most developed of the beach areas housing

First-class accommodation in modern hotels or comfortable chalets is available around the island. Restaurants serve a variety of local and international fare with live music and energetic ambience.





Go snorkelling and diving in the Payar Island Marine Park, 19 nautical miles south of Langkawi. Segantang Island, Kaca Island and Lembu Island are other islands that make up the Marine Park. For those shy of the sea, hop into a glass-bottomed boat and watch the underwater world unfurl below. Speedboats takes about 30 minutes and catamarans takes one hour.

Langkawi offers a back-to-nature experience for all. From waterfalls to mysterious caves, visitors will discover that Langkawi is more than a beach lovers' paradise.

There is a host of themed attractions in Langkawi providing excitement for young and old travellers alike. Come and discover the variety of aquatic life at the Underwater World Langkawi. One of the largest public aquariums in the country, it features stingrays, sharks, moray eels and green turtles together with exotic fishes and sea plants.

There are also interesting handicraft centres and souvenir shops located around the island offering items such as batik outfits and silverware. Some handicraft centres have batik workshops for

visitors to try their hand at batik-painting. Those who wish to be pampered with a relaxing massage amidst the lush backdrop of the rainforest can head to the numerous spas on the island.

With an attractive range of duty-free goods to choose from in Langkawi, shopping here is a real treat. From perfumes to handbags and gadgets, the attractive prices make shopping irresistible!

Getting There

By Road

Visitors travelling by road will have to drive to Kuala Kedah or Kuala Perlis, the main jumping-off points by ferry to Langkawi. Regular, air-conditioned buses are available from Kuala Lumpur to Kuala Perlis. Visitors to Kuala Kedah can disembark in Alor Setar and proceed to Kuala Kedah Jetty by bus or taxi. The journey to Kuala Kedah takes about six hours while Kuala Perlis is another hour away.



By Air

Malaysia Airlines provides direct air services from the Kuala Lumpur International Airport (KLIA) to Langkawi. Alternatively, visitors can fly via AirAsia, Malindo Air and Firefly. AirAsia operates from the Kuala Lumpur International Airport 2 (KLIA 2) in Sepang while Firefly operates from the Sultan Abdul Aziz Shah Airport in Subang. Malindo Air operates from both Sepang and Subang, while Scoot Air operates flights to Langkawi from Singapore.

By Rail

The KTM rail service provides fast and comfortable electronic trains from Kuala Lumpur to Alor Setar in Kedah. Upon disembarking in Alor Setar, visitors can take a bus or taxi to Kuala Kedah for the ferry to Langkawi. In addition to the electronic train, the regular train service also connects visitors from Kuala Lumpur to Arau in Perlis. From Arau, taxis and buses are available to Kuala Perlis, another jumping-off point to Langkawi.

By Sea

Express ferries provide daily services to Langkawi from both Kuala Kedah and Kuala Perlis. The journey takes about 1 hour 30 minutes and 1 hour respectively. From Penang to Langkawi, the ferry takes 2 hours 30 minutes. The island is also a stopover for Star Cruises, one of the largest luxury cruise lines in the world.



Tourism Malaysia Tourist Information Centres:

Langkawi International Airport Tel: 604 955 7155

Kompleks Jetty Point, Kuah Jetty Tel: 604 966 0494





as Seberang Perai. George Town, its capital, is a UNESCO World Heritage City with fascinating historical buildings and cultural landmarks. Penang's northern shoreline, characterised by expansive stretches of golden sand and glittering waters, is a popular holiday spot for foreign and local visitors alike.

Batu Feringghi, situated along the coastal road northwest of George Town, is the most popular beach in Penang, lined with a string of international-standard hotels and resorts. Soak in the sun or unwind

parasailing to enjoy the view of the beach from the sky.

As the sun sets, Batu Feringghi comes alive with a carnival-like atmosphere with an open-air bazaar selling anything from ornate curios to enticing mementos. Watch local artisans demonstate the intricate art of craft-making and batik-painting. Dubbed the Feringghi Walk, the bazaar offers shoppers a host of souvenir items.









At the northwestern end of the coastal road lies Teluk Bahang. Its idyllic beach offers a solitary luxury hotel promising a tranquil ambience for those who prefer privacy. Nearby is the Tropical Spice Garden, a living collection of more than 500 varieties of flora from Malaysia and around the world. The eight-acre valley is reputedly the largest showcase of tropical herbs and spices in the region.

Monkey Beach, a secluded spot in the northwest of the island, is ideal for quiet picnics under shady casuarinas. Adventure-lovers can explore the jungle trail from Monkey Beach to the Muka Head Lighthouse, perched atop a 785-feet-high cliff.





Further away, Kerachut Beach offers an unspoilt environment and picturesque views. In the hinterland, a lake containing distinct layers of freshwater and seawater is an added attraction. Both of these beaches are only accessible by boat or by hiking trails from Teluk Bahang. Enquire with the respective resorts or private boat operators. Avid birdwatchers or outdoor lovers can delight in taking the jungle trail to observe monkeys, squirrels and other small animals along the way.

To experience the charms of Penang, take a city tour for a glimpse of its nostalgic past. The Esplanade and Karpal Singh Drive in George Town are delightful seafronts for an evening stroll. The former has a distinctive landmark of Fort Cornwallis, erected by Captain Francis Light in the early nineteenth century, while the latter dominated by two modern art sculptures – Celebration of Our Blue Sky (a set of four blue pillars) and Rhythm of Light (musical notes sculpture). Further up is Gurney Drive, a gastronomic paradise featuring an assortment of local delicacies.

Little India and Campbell Street delight with an endless assortment of bric-a-brac, souvenirs and antiques. Not to be missed when visiting this island are the spectacular street art and wroughtiron markers scattered around the heritage city of George Town, particularly along Armenian Street.

Getting There

By Road

The Penang Bridge and the Sultan Abdul Halim Muadzam Shah Bridge connect Penang Island to the mainland. A toll is levied on the mainland's side of the bridge. Buses to Penang are available from most parts of the country.

By Air

Malaysia Airlines operates direct air services to Penang from the Kuala Lumpur International Airport (KLIA). The budget carrier, AirAsia, flies to Penang from Kuala Lumpur as well as from Medan, Jakarta, Surabaya, Singapore, Ho Chi Minh City, Hanoi, Bangkok and Phuket. Firefly connects the island to the capital city of



Malaysia as well as international destinations such as Phuket and Banda Aceh. Malindo Air also serves the Penang route from the Sultan Abdul Aziz Shah Airport in Subang including international destinations from Phuket and Banda Aceh.

By Rail

KTM or Malayan Railway provides train services to Butterworth from Kuala Lumpur, Alor Setar and Padang Besar, as well as from Hat Yai and Bangkok in Thailand.

By Sea

Ferry services are also available from Langkawi. The journey takes around 2 hours and 30 minutes. Penang is a stopover for the luxury cruise line, Star Cruises.

USEFUL CONTACTS

Tourism Malaysia Northern Region Tel: 604 261 0058







LYING OFF PERAK ON THE WEST COAST OF PENINSULAR MALAYSIA, THIS TRANQUIL ISLAND WITH ITS WHITE SANDY BEACHES AND CHARMING FISHING VILLAGES WILL ENTHRALL YOU.

According to legend, the name Pangkor originates from the Thai word Pang Ko meaning 'beautiful island'. However others believe it may have been a memorial to Pang Kui, a legendary Chinese adventurer said to have lent his skills in seamanship to the bands of pirates this island once sheltered.

Pangkor's main attractions are undoubtedly the wonderful offerings of its pristine beaches on the western coastline.

Pasir Bogak Beach, a snorkelling site with an extensive reef and shallow waters, faces the channel between Pangkor and Pangkor Laut. Located near Pangkor town, this popular destination is a favourite haunt for picnickers due to its shady trees. Here, visitors can enjoy a kayak run or the simple pleasure of beachcombing.

Teluk Nipah is where tourists can enjoy both solitude and excitement by the beach. Take in the soothing lush greenery or browse the open-air stalls by the beach. A walk across to Giam Island at low tide will reward you with a treasure trove of marine life.

Pangkor Laut houses an exclusive resort named after the island. For those seeking complete rejuvenation, pamper yourself at the luxurious Spa Village.

Lumut is the staging point to Pangkor if arriving by road or rail. Located 83 km from Ipoh, the state capital, Lumut is home to the country's principal naval base and a commercial port. Teluk Batik in the south of Lumut is popular for camping, boating and windsurfing. Nearby is Marina Island, a man-made island housing

the luxury Marina Island Resort.

Eating out in Pangkor is a delight as there are restaurants serving both local and international cuisine. Alternatively, head to Pangkor town to enjoy fresh seafood.

Pangkor Laut

Pangkor Laut is a world-renowned tropical island destination. The privately-owned island resort boasts one of the finest beaches in the Straits of Malacca. Sunset cruises can be specially arranged upon request. Couples can choose to have dinner by the Emerald Bay which affords scenic views for a truly romantic experience.







By Sea

Pangkor can be accessed via a 30-minute boat ride from Lumut Jetty. There are departures every hour. It is also accessible via a 10-minute ferry ride from Marina Island Jetty Complex, which offers nine daily departures. Services begin at 7.15am and end at 7.15pm.





PORT DICKSON, NEGERI SEMBILAN

PORT DICKSON IS THE MOST POPULAR BEACH IN PENINSULAR MALAYSIA'S WEST COAST. ITS PROXIMITY TO THE NATION'S CAPITAL, AND AMPLE ACCOMMODATION FACILITIES MAKE IT A PREFERRED DESTINATION FOR A HOST OF EVENTS AND RECREATION.



Port Dickson, or fondly known as PD, is the pride of Negeri Sembilan. This state is well-known for its unique matrilineal system of Adat Perpatih and the Minangkabau culture, which is distinctly reflected in the state's architectural design feature of upswept roofs.

Port Dickson has an almost unbroken coastline stretching up to 18km. Its sunny beaches, lined by tall palm trees and shady casuarinas, are washed by the gentle waves of the Straits of Malacca. Teluk Kemang, Tanjung Tuan, Saujana, Cahaya and the Blue Lagoon beaches are popular tourist spots here.

Teluk Kemang, situated on the 8th mile of the coastal road, is one of the longest stretches in Port Dickson. Enjoy a splash in the warm waters, or delight in activities such as canoeing, parasailing, yachting or speed boat rides. The Blue Lagoon, 18 km south of Port Dickson town, is tucked away from the main road and offers hours of fun in an undisturbed setting. Raptor Watch is one of the exciting annual events held along these beaches.





the Port Dickson coastline. Alternatively, camp out by the beach for a pleasant night under the stars.

Port Dickson holds the distinction of being the first place where competitive sailing was introduced in the country. The Admiral Marina and Leisure Club offers excellent and comprehensive facilities for yachters including moorage, full club services, brokerage and boat repairs. The Royal Port Dickson Yacht Club has extensive facilities for members and is able to accommodate Optimist and Laser crafts.

This charming coastal town has a variety of attractions, from nature-based temptations to historical monuments. Close to Blue Lagoon is Cape Rachado or Tanjung Tuan Lighthouse. Built in the 16th century, this lighthouse was used to guide vessels sailing to Melaka, then a thriving port-of-call in the region.

Enjoy breathtaking views of the coastline from this vantage point. To the northeast of Port Dickson is the Lukut Fort, erected to protect the tin-rich town of Lukut. The museum here offers glimpses of the town's history.

Dining out at the local restaurants in Port Dickson provides a delightful choice of delicious fresh seafood, exotic local dishes as well as Western fare.

Getting There

By Road

Port Dickson is located along the coastal road an hour's drive from Seremban. The latter is about 90 km south of Kuala Lumpur on the North-South Expressway, 40 km from the Kuala Lumpur International Airport (KLIA) and 50 km from the Kuala Lumpur International Airport 2 (KLIA 2) in Sepang. Regular bus and taxi services connect Port Dickson to Kuala Lumpur and Seremban.

By Rail

Rail travelers have to disembark in Seremban with is serviced by KTM Komuter and ETS trains from Kuala Lumpur.

ISLANDS OF JOHOR

THE MAGICAL ISLANDS OF JOHOR ARE ENDOWED WITH CRYSTAL CLEAR WATERS, POWDERY WHITE SAND AND COLOURFUL MARINE LIFE.



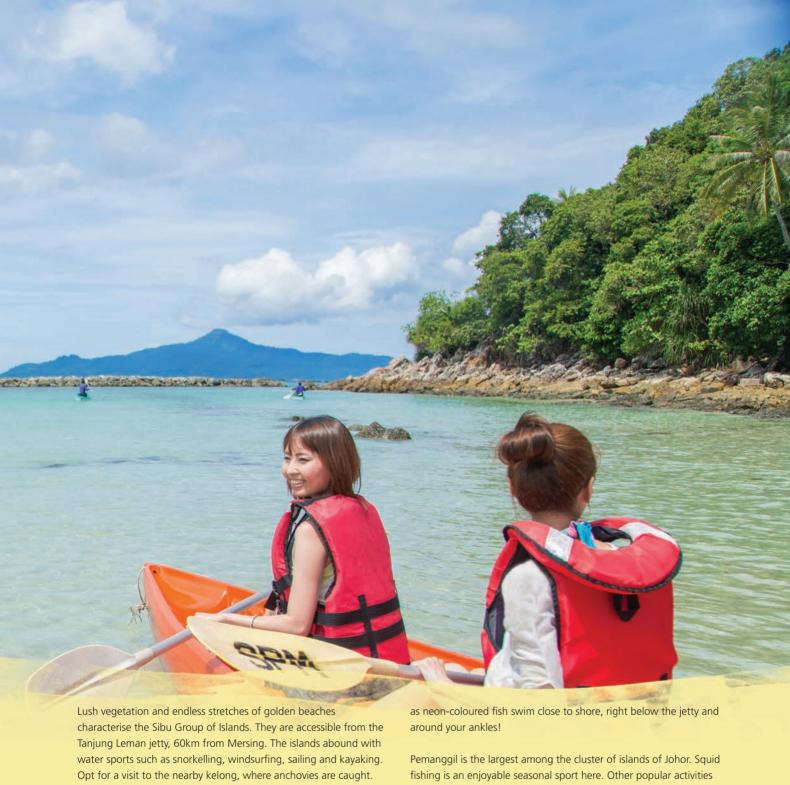
coastline flanked by the South China Sea in the east, extending around its southern tip to the western shoreline overlooking the Straits of Malacca. Johor Bahru, the state capital, is the site of several historical buildings and landmarks.

Located off the coast of Mersing, the Sultan Iskandar Marine Park is made up of 13 islands in six island clusters namely Pulau Tinggi, Pulau Aur, Pulau Pemanggil, Pulau Besar, Pulau Sibu and Pulau Rawa. Snorkelling and scuba diving are the main activities mangroves, making it a favorite destination for nature-lovers. Various types of beach accommodation is available.

Like a necklace of glittering jewels, the islands of Sibu, Rawa, Pemanggil, Aur, Tinggi, Besar, Tengah, Mensirip and Hujung lay nestled off Johor's eastern coast. They are accessible from Mersing, a charming coastal town and the jumping-off point to the worldrenowned Tioman Island.







For some adventure, hike through the jungle trails leading to unspoilt mangrove swamps.

The island of Rawa is perfect for snorkelling, kayaking and windsurfing. Famed for its tall palm trees, white sand and secluded coves, this is the ideal tropical getaway. Get close to the marine life are jungle-trekking, snorkeling and diving.

The islands of Tinggi, Besar, Tengah, Mensirip and Hujung are idyllic secluded getaways. These islands boast beautiful beaches with shady cool trees and clear waters. Perfect for simply working on nothing but a tan!



Over on the mainland, the popular seaside destination of Desaru commands a magnificent view of South China Sea, and boasts 25km of inviting beaches fringed by palm trees and casuarinas. Located at the southeastern corner of Johor, the waters here are conducive for swimming, waterskiing, canoeing and catamaran sailing. In Desaru, you can also enjoy thrilling adventures such as learning how to fly an ultra-light aircraft or take part in a go-kart race. Other forms of recreation include jungle trekking, horseback riding, archery and off-road adventures. The Desaru International

Triathlon and Kite Board Tour Asia-Asia Pacific Hydrofoil Series are two of the exciting annual events that can be found here.

Mersing is the main staging point to Johor's islands in the South China Sea. It is 138km north of Johor Bahru or a two-hour drive from there. Tourists can also make travel arrangements with tour operators stationed here. Nearby beaches of Penyabong, Air Papan, Teluk Buih and Tenglu are also worth visiting.



Getting There

From Kuala Lumpur, drive along the North-South Expressway and exit in Kluang to get to either Mersing or Tanjung Leman. Both serve as departure points to the islands. Mersing and Tanjung Leman can also be accessed from Johor Bahru via Kota Tinggi. The drive to Mersing from Kuala Lumpur takes about four hours. Overnight buses are available from Kuala Lumpur and the journey takes about six hours. From Singapore, Mersing can be reached in two and a half hours by car.

By Rail

KTM has rail services from Kuala Lumpur to Kluang. From Kluang, public transportation is available to the jetty.

USEFUL CONTACTS

Tourism Malaysia Tourist Information Centres:

Sultan Iskandar Building Tel: 607 227 0822 / 1822

JB Sentral Tel: 607 224 4133



TIOMAN, PAHANG

HAILED AS ONE OF THE BEST ISLAND GETAWAYS IN THE WORLD, TIOMAN IS FAMED AS THE SETTING FOR "BALI HAI" IN THE HOLLYWOOD MUSICAL, SOUTH PACIFIC.



Pahang, the largest state in Peninsular Malaysia, is home to Tioman, an enchanting island in the South China Sea. The state is blessed with a beautiful coastline, which offers endless tropical bliss for sun-seekers.

Tioman is the largest and most developed of the volcanic islands that form the Tioman Marine Park. According to legend, the island is the final resting place of a beautiful dragon princess. Until today, the island bears a startling resemblance to a sleeping dragon.

A sense of peace, tranquility and simplicity embraces visitors upon arrival. The waters around Tioman are ideal for water sports including swimming, boating, kayaking or windsurfing. Its warm waters and good visibility make it a paradise for underwater explorations. Discover astounding sights such as colourful gorgonian sea fans, staghorn corals, nudibranchs and beautifully sculptured sea sponges. Marine life such as Napoleon fish, golden striped trevally, bumphead parrotfish and shoals of fusiliers swim playfully in the depths.

Those without a strong affinity to water can still enjoy these sights in a glass-bottomed boat. Divers will enjoy trips to outlying islands as it provides opportunities to encounter harmless black-tip sharks, moray eels and other pelagic species.

For a touch of adventure, take a boat ride to Monkey Beach, or the uninhabited islands of Tulai and Renggis for a swim and a picnic.

There are several villages scattered around the island's coastline, the larger ones being Salang, Tekek, Genting, Paya and Juara. Each village offers a different atmosphere and a unique experience to enjoy.

Salang, situated on the northwest of the island, enjoys immense popularity for its crystal-clear waters and colourful corals close to the shoreline. Spend a day exploring the vibrant underwater gardens or enjoy a nap in a hammock while hearing the soothing sound of gentle waves. A stroll by the beach in the evenings will reward visitors with a spectacular view of the sun setting against the horizon.

Tekek, located midway on the island's western coastline, has the longest stretch of beach on the island. This village is the gateway to Tioman by air and sea. It is also the closest village to the Berjaya Tioman Beach, Golf & Spa Resort, the island's only five-star accommodation.

The Genting village, further south of Tekek, is enveloped by a serene and rustic atmosphere. The tranquil beach boasts stretches of golden sand ideal for long strolls along the shore.



The island's southernmost village, Mukut, is surrounded by nature in its purest form. Towering against its skyline are the Twin Peaks or Dragon's Horns, an unmistakable landmark of the island.

Getting There

By Road

Teluk Gading in Pahang and Mersing in Johor are two take-off points to Tioman. Teluk Gading is a 3 ½ hours' drive via the North-South Expressway. Visitors can exit at the Senawang Interchange, proceed to Muadzam Shah and Rompin before arriving at Teluk Gading. To get to Mersing from Kuala Lumpur, exit at Kluang along the North-South Expressway. There is a direct bus from KL (Terminal Bersepadu Selatan) to Teluk Gading that takes closer to 6 hours

Bv Air

SKS Airways will fly to Tioman from Sultan Abdul Aziz Shah Airport in Subang starting March 2022.

By Sea

The island is accessible by boat from the jetties in Teluk Gading and Mersing. The ride takes about 1 hour and 30 minutes, depending on sea conditions.







is home to the world-famous Club Med. A number of water sports such as catamaran sailing and kayaking can be enjoyed here. The excellent wind conditions in Cherating make it the perfect site for windsurfing and kite flying.


Hire a bicycle and explore the beach surroundings. Look out for small eateries by the roadside selling inexpensive local favourites and interesting stalls selling souvenirs.

spot for turtle watching. During the nesting period, turtles come to lay eggs at its turtle sanctuary.

Nearer to the town of Kuantan are the beaches of Teluk Chempedak and Balok. Sailing, windsurfing and waterskiing can be enjoyed when wind and sea conditions are favourable. Beserah, less than ten minutes from Kuantan, is a quaint fishing village.







or Kemaman in Terengganu, and disembark at Cherating.





its unique appeal. The islands of Redang, Perhentian, Lang Tengah, Kapas and Tenggol are jewels in Terengganu's crown.

Redang, situated 45km off the coast of Kuala Terengganu, is the largest of all Terengganu's islands. From the very first glance, Redang will enchant visitors with its compelling beauty. Its incredibly azure waters fringed by white sand, against the backdrop of

Dalam Kecil, a sheltered cove tucked away on the northeast of the island. Teluk Dalam Kecil is the location of The Taraas Beach & Spa Resort, a five-star accommodation on the island.

Stretching over 800m, Pasir Panjang is a dream come true for sun-seekers. Here, underneath the clear blue sky, one can spend hours by basking in the sun, or strolling by the beach and feel the







a number of resorts overlooking the sea, offering various styles of accommodation.

A myriad of surprises await beneath the bewitchingly blue sea. The waters teem with a wealth of marine life and corals, and the good visibility makes it ideal for snorkelling and diving. At the Marine Park Centre, friendly wrasses, sergeant majors and breams swarm around snorkellers. Divers can look forward to thrilling encounters with black-tip sharks. Rare giant clams and hawksbill turtles have also been sighted here.

21km off Terengganu's coastline. Made up of two islands, Perhentian Besar and Perhentian Kecil, they are abound with exciting activities for sun-seekers. The waters around Perhentian offer some of the best dive sites in the country. Fusiliers, Scorpionfish, Rabbitfish and Christmas Tree Worms are among the sights which will leave snorkellers spellbound.





Lang Tengah, a 30-minute boat ride from Redang, is one of the state's best-kept secrets. Located midway between the islands Redang and Perhentian, its sparkling white sand and aquamarine waters are simply irresistible. The varieties of hard and soft corals and prolific marine life here make it a perfect destination for divers.

The smaller islands of Kapas and Tenggol are delightful gems for divers with their scenic beaches, underwater rock formations and a plethora of marine life. Its mainland has several spots that feature scenic palm-lined beaches and luxurious resorts. Resorts World Kijal, Sutra Beach Resort and Tanjung Jara Beach Resort charm visitors with their rustic architecture and impressive facilities.

Getting There

Travel along the East Coast Highway from Kuala Lumpur to Kuala Terengganu.

Pulau Perhentian Kecil and Perhentian Besar

Visitors to these two islands can take a two-hour drive to the town of Kuala Besut, situated about 105km from Kuala Terengganu. Boats are available from Kuala Besut Jetty. The ride takes about 20 to 30 minutes.



Pulau Redang and Pulau Lang Tengah

The gateway town to these islands is Merang, situated about 45km from Kuala Terengganu. From Merang Jetty, the ride to Pulau Redang takes about 45 minutes while Lang Tengah is about 1 ½ hours away.

Pulau Redang and Pulau Bidong

These islands are accessible from Shahbandar Jetty in the city. The ride takes about 1 $\frac{1}{2}$ hours.

Pulau Kapas and Pulau Gemia

The islands of Kapas and Gemia can be accessed via Marang, situated about 20km from the city. The boat ride from Marang Jetty takes about 20 to 30 minutes.

Pulau Tenggol

Visitors to Pulau Tenggol can drive to the town of Kuala Dungun, about 70km from Kuala Terengganu. From Kuala Dungun Jetty, the boat ride to Pulau Tenggol takes about 1 ½ hours.

USEFUL CONTACTS

Tourism Malaysia Regional Office East Coast (Pahang, Terengganu, Kelantan) Tel: 609 567 7112 / 7115 / 7116

By Air

Malaysia Airlines and the budget carrier AirAsia, Malindo Air and Firefly provide direct air services from Kuala Lumpur to Kuala Terengganu and Kota Bharu in Kelantan (the nearest airport to Kuala Besut). Additionally, Kota Bharu is served by Firefly.







THIS GATEWAY TO BORNEO SHOWCASES DIVERSE CULTURES, A TIMELESS KAINFOREST AND ANCIENT CAVES. ITS EXTENSIVE COASTLINE IS A PARADISE OF ALLURING BEACHES AND ISLAND RETREATS.



Sabah is caressed by the South China Sea on its west and the Sulu and Celebes seas on its eastern coastline.

Kota Kinabalu, Sabah's capital, offers top-notched properties such as the Shangri-La Tanjung Aru Resort and the Sutera Harbour Resort and Spa. Both resorts offer spectacular views of the South China Sea and the Tunku Abdul Rahman Park islands. The Sutera Harbour Resort offers a full range of recreational facilities, including a golf course, marina and spa.

In the vicinity of the airport, the Tanjung Aru Beach is a popular spot to watch the beautiful sunset and relax at the beachside cafes. Tanjung Aru is also the gateway to explore several of Sabah's delightful attractions. Go on a ride in the North Borneo tourist steam train and take in the scenic countryside.

A treasured marine heritage, the five islands of the Tunku Abdul Rahman Park are surrounded by extensive coral reefs. Its proximity to Kota Kinabalu makes it a popular playground for water sports enthusiasts, sun-seekers, swimmers and snorkellers.









rehabilitation programme. Visitors who would like to see these primates can head to Sepilok Rehabilitation Centre.




For some privacy and seclusion, try the Paka Beach in Tuaran where a six-kilometre shoreline, hugged by coastal vegetation, glitters invitingly. The glorious beach offers pristine nature with no intrusions of modernity. Delight in a picnic, take leisurely strolls along the shore or enjoy hours of swimming. The beach will also be an excellent retreat for sunbathing as it ensures a quiet environment.

En route, visit the Bajaus, famed as 'Sea Gypsies' and enjoy a boat ride through the mangroves. For a trip to this beach, prior arrangements can be made with tour operators.

Blessed with ancient shipwrecks and an abundant marine life, Mantanani Island lies approximately 45 minutes off Kuala Abai Jetty in Kota Belud. The knife-shaped Mantanani Besar has a beach stretching up to 2,500m. The island also has a diverse marine life with a visibility of up to 40m.

To the north of Sabah is Kudat Beach, where visitors can enjoy crystal-clear waters and picturesque scenery while visiting the Rungus tribe in their longhouses.

For the exhilarating feeling of standing on land's end, visit the Simpang Mengayau Bay, at the tip of Borneo. Located north of Kudat, this stretch of beach is excellent for swimming and to watch the sunrise and sunset.





Sabah has a host of captivating islands among which is Pulau Tiga Park, better known as 'Survivor Island' as it was featured in the TV reality show 'Survivor'.

The islands of Layang Layang, Turtle Island, Mabul, Kapalai and Sipadan are outstanding diving sites in the region.

Labuan, known as the 'International Garden Island of Borneo', is a major destination as well as the site of several World War II memorials.

Getting There

By Air

Malaysia Airlines, the budget carrier AirAsia and several international carriers operate direct and connecting flights from Kuala Lumpur to Kota Kinabalu, Sandakan, Tawau and Labuan.

USEFUL CONTACTS

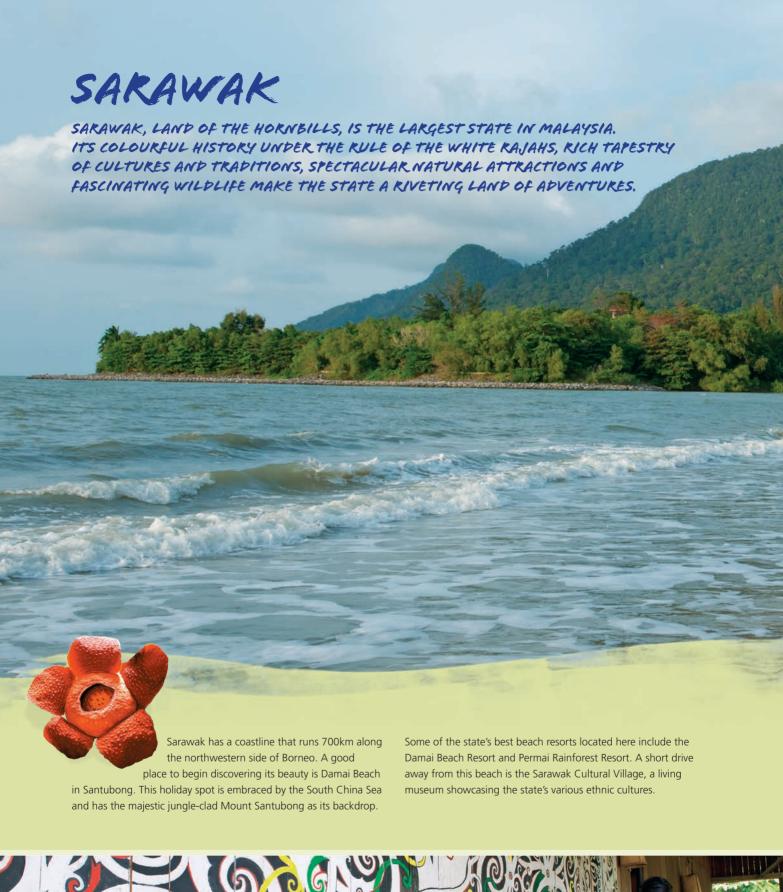
Tourism Malaysia Tourist Information Centre:

Kota Kinabalu International Airport Terminal 1 Tel: 6088 413 359













Located about $1\frac{1}{2}$ to 2 hours' drive from Kuching are the pristine beaches of Sematan, Pandan and Siar Beach, ideal for swimming and sunbathing.

Just a 30-45minutes' boat ride away from Damai Beach are the Satang Besar and Satang Kecil islands, sanctuaries for green turtles. Day trips can be made to the Satang Besar Island with the permission of the Talang–Satang National Park office.





Sarawak's national parks offer a host of adventures for eco-lovers. Tanjung Datu National Park, at the western tip of Sarawak, has some of the state's most beautiful beaches and vibrant coral life. Similajau National Park, in the northeast, features golden sandy beaches that face the South China Sea. In Bako National Park, discover a sandy coastline that is ideal for swimming and sunset watching. Sightings of the long-nosed proboscis monkey, a species unique to Borneo, will be a memorable experience.

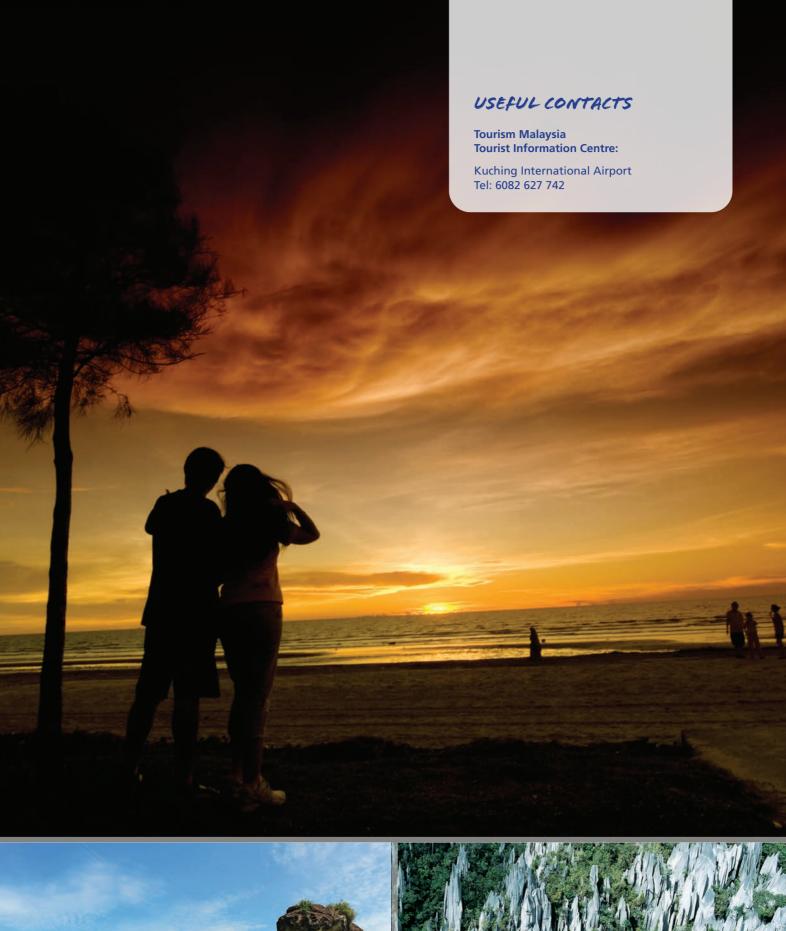
On the northernmost corner of Sarawak, the long stretches of beaches in Miri are a popular weekend getaway. The Luak Bay Esplanade and Hawaii Beach are among the well-known shores in Miri. Miri is dubbed the 'gateway to adventure' as it is the take-off point to exciting destinations such as Gunung Mulu, Niah Caves, Lambir Hills and Bario and the Kelabit Highlands.

Getting There

By Air

Malaysia Airlines and the budget carrier AirAsia operate direct and connecting flights to Kuching, Miri, Bintulu and Sibu. Kuching and Miri are also served by Malindo Air.







MALAYSIA AT A GLANCE

COUNTRY

The federation of Malaysia comprises Peninsular Malaysia, which is made up of 11 states, three Federal Territories as well as the states of Sabah and Sarawak situated in Borneo.

CAPITAL CITY

Kuala Lumpur

GEOGRAPHICAL LOCATION

Lying 2° to 7° north of the Equator, Peninsular Malaysia is separated from Sabah and Sarawak by the South China Sea. The Peninsular shares a common border with Thailand in the north, while its southern neighbour is Singapore. Sabah and Sarawak share a common border with Indonesia while Sarawak also shares a border with Brunei Darussalam.

AREA

329,758 sq km

TIME

The standard Malaysian time is eight hours ahead of GMT and 16 hours ahead of the U.S. Pacific Standard Time.

POPULATION

33.4 million

PEOPLE

Malaysia has a diverse population. Its multicultural fabric is made up of the Malays, who form the majority of the population, as well as the Chinese, Indians, Portuguese Eurasians and Straits Chinese, along with the indigenous communities of Peninsular Malaysia and the ethnic groups of Sabah and Sarawak.

LANGUAGE

Bahasa Malaysia (Malay) is the national language but English is widely spoken. Malaysians also speak various languages and dialects.

RELIGION

Islam is the official religion but all other religions are practised freely.

GOVERNMENT

Malaysia practices parliamentary democracy and constitutional monarchy. The Head of State is the Yang di-Pertuan Agong and the Head of Government is the Prime Minister. The country has a bicameral legislative system.

CLIMATE

Malaysia has a tropical climate and the weather is warm all year round. Temperatures range from 21°C to 32°C and the annual rainfall varies from 2,000 mm to 2,500 mm.

ECONOMIC PROFILE

Manufacturing constitutes the largest component of Malaysia's economy while tourism and primary commodities such as petroleum, palm oil, natural rubber and timber are major contributors to its economy.

ENTRY REQUIREMENTS

Visitors must be in possession of a valid passport or travel document with a minimum validity of six months beyond the intended visiting period. Citizens of most countries do not require visas for social or business visits. For further information, please visit or call the nearest Malaysian diplomatic mission or Tourism Malaysia office.

CURRENCY

The unit of currency is the Malaysian Ringgit, which is denoted as RM or MYR. Foreign currencies can be converted at banks and money changers. Transactions can be carried out using the Malaysian currency or via credit cards and online banking services. Of late, cashless transactions such as e-wallets and mobile payments have grown in popularity. Cashless transactions can be found in most establishments in the cities.

BANKING HOURS

In most states, banks are open from Monday to Friday from 9.15 am to 4.30 pm. In Kelantan and Terengganu, banks are closed on Friday and Saturday. Check the websites of the relevant banks for details on operating hours and rest days. Online banking services are available.

WORKING DAYS

Most states observe Monday to Friday as working days while Saturday and Sunday are rest days. In the states of Johor, Kedah, Kelantan and Terengganu, working days are from Sunday to Thursday. Friday and Saturday are observed as rest days. This applies to government offices and many private establishments.

ELECTRICITY

The voltage used throughout Malaysia is 220 - 240 volts AC, at 50 cycles per second. Standard 3-pin square plugs and sockets are used.

COMMUNICATIONS TECHNOLOGY

Malaysia is linked internationally via the Internet. There is a stable 4G mobile network coverage in the country. Wi-fi connection is available at most hotels, restaurants and transport terminals. Upon arrival, travellers can easily get a local prepaid SIM card at airports or shopping malls. The package comes with preloaded credit and data. Travellers will be required to present their passport/ID for registration when purchasing the SIM cards.

GETTING TO MALAYSIA

The main gateway to Malaysia is the Kuala Lumpur International Airport (KLIA) which is also known as KLIA Terminal 1. It is located about 40 km south of Kuala Lumpur. Over 40 international airlines fly into the country via KLIA.

Malaysia Airlines, the national carrier, is a member of the oneworld airline alliance and offers connectivity to 1,000 destinations over 170 territories.

KLIA Terminal 2 (formerly known as KLIA 2), is situated about 1.5 km away from the main terminal and serves as the world's largest terminal dedicated to low-cost carriers. Airlines that operate from Terminal 2 include AirAsia and AirAsia X. Other international airports in the country are situated in Langkawi, Penang, Johor Bahru, Kota Kinabalu and Kuching. Skypark Terminal or Sultan Abdul Aziz Shah Airport in Subang is the main base for Firefly, Batik Air and private carriers.

The country's largest seaport is Port Klang, a major shipping and cargo terminal. Other main entry points by sea are located in Langkawi, Penang, Melaka, Johor, Labuan, Kuching and Kota Kinabalu.

GETTING AROUND

Malaysia has excellent domestic air links serviced by Malaysia Airlines as well as carriers such as AirAsia, Firefly and Batik Air. The country has a well-developed and efficient public transportation system served by buses, taxis as well as trains. GrabCar and other e-hailing services are available in Malaysia.

Malaysia Tourism Promotion Board (Ministry of Tourism, Arts and Culture Malaysia) Malaysia lourism Promotion Board (Ministry of Tourism, Arts and Culture Malaysia)
9th Floor, No. 2, Tower 1, Jalan P5/6, Precinct 5, 62200 Putrajaya, Malaysia
Tel: 603 8891 8000 • Tourism Infoline: 1 300 88 5050 (within Malaysia only) • Fax: 603 8891 8999
E-mail: enquiries@tourism.gov.my • Website: www.malaysia.travel

LOCAL REGIONAL OFFICES CENTRAL REGION

(Kuala Lumpur, Selangor, Negeri Sembilan) Kuala Lumpur Level 2, MaTiC New Building

109, Jalan Ampang, 50450 Kuala Lumpur Tel: 603 2161 0166 / 0312 / 0328 / 0348 Fax: 603 2161 0049 E-mail: enquiries@tourism.gov.my

SOUTHERN REGION

(Melaka, Johor) Johor

Suite 13-02, Level 13 Menara JLand, 80000 Johor Bahru, Johor. Tel: 607-222 3590 / 3591 Fax: 607-223 5502

E-mail: enquiries@tourism.gov.my NORTHERN REGION

(Perak, Penang, Kedah, Perlis)

Penang No. 11, Lebuh Pantai 10300 George Town, Penang Tel: 604 261 0058 Fax: 604 262 3688 E-mail: enquiries@tourism.gov.my

EAST COAST REGION

(Pahang, Terengganu, Kelantan) Pahang Lot 7 & 9. Ground Floor, ICT Hub

Jalan Putra Square 4, Putra Square 25200 Kuantan, Pahang Tel: 609 567 7112 / 7115 / 7116 Fax: 609 566 7114 E-mail: enquiries@tourism.gov.my

TOURIST INFORMATION CENTRES

B-7-2 & B-8-2, Block B KK Times Square Signature Office Off Coastal Highway 88100 Kota Kinabalu, Sabah Tel: 6088 211 732 / 248 698 / 447 075 Fax: 6088 241 764 E-mail: enquiries@tourism.gov.my

Sarawak

Parcel 297-2-1, 2nd Floor, Riverbank Suites 93100 Kuching, Sarawak Tel: 6082 246 575 / 775 Fax: 6082 246 442 E-mail: enquiries@tourism.gov.my

OVERSEAS OFFICES

AUSTRALIA Svdnev

Suite 7.03, Level 7, 151 Castlereagh Street

Sydney, NSW 2000, Australia Tel: 00 61 2 9286 3055 Fax: 00 61 2 9283 8311 E-mail: malaysia@malaysiatourism.com.au Website: www.tourismmalaysia.com.au

BRUNE

Unit No 1.14 - 1.15, First Floor The Rizqun International Hotel, Gadong BE3519 Negara Brunei Darussalam Tel: 00 673 238 1575 / 1576 Fax: 00 673 238 1584 E-mail: mtpb.brunei@tourism.gov.my

CHINA

Beijing

Tourism Section, Embassy of Malaysia Room 506 - 507, Air China Plaza No. 36, Xiaoyun Road, Chaoyang District Beijing 100027, People's Republic of China Tel: 00 86 10 8447 5056 Fax: 00 86 10 8447 5798 E-mail: mtpb.beijing@tourism.gov.my Website: mtpb.beijing@tourism.gov.my

Guangzhou Consulate General of Malaysia (Tourism

Section) Room 3216, 32nd Floor, CITIC Plaza Office No. 233, Tian He Bei Road, Guangzhou People's Republic of China Tel: 00 86 20 3877 3691 / 0303 Fax: 00 86 20 3877 3692 E-mail: mtpb.guangzhou@tourism.gov.my

Website: www.tourismmalaysia.cn

Shanghai

Consulate General of Malaysia (Tourism Section)
Unit 1109, Level 11, CITIC Square 1168 Nanjing Road West, Jing An District Shanghai 200041, People's Republic of China Tel: 00 86 21 5292 5252 Fax: 00 86 21 5292 5948 E-mail: mtpb.shanghai@tourism.gov.my Website: www.tourismmalaysia.cn

FRANCE

Paris

29 Rue des Pyramides, 75001 Paris, France Tel: 00 33 1 429 741 71 Fax: 00 33 1 429 741 69 E-mail: malaisie@sfr.fr

GERMANY

Frankfurt

Weissfrauenstrasse 12 - 16 D-60311, Frankfurt Am Main Federal Republic of Germany Tel: 00 49 69 4609 23420 Fax: 00 49 69 4609 23499 E-mail: mtpbfrankfurt@tourism.gov.my Website: www.tourismmalavsia.de

HONG KONG

c/o Consulate General of Malaysia Ground Floor, Malaysia Building 50 Gloucester Road, Wan Chai Hong Kong. Tel: 00 85 2 2528 5810 / 5811 Fax: 00 85 2 2865 4610 E-mail: mtpb.hongkong@tourism.gov.my Website: www.tourismmalaysia.com.hk

INDIA

Chennai

Chennai 4th Floor, Vijaya Towers No. 4, Kodambakkam High Road Chennai 600034, Republic of India Tel: 00 91 44 4506 8080 / 8181 Fax: 00 91 44 4506 8383 E-mail: mtpb.chennai@tourism.gov.mv Website: www.malaysiajao.com

Mumbai

The Capital A- 410, Bandra Kurla Complex Bandra (E), Mumbai 400051 Republic of India Tel: 00 91 22 6741 1120 / 21 / 22 Fax: 00 91 22 6741 1119 E-mail: mtpb.mumbai@tourism.gov.my Website: www.malaysiajao.com

New Delhi

D7/8, Ground & First Floor Vasant Vihar, New Delhi 110057 Tel: 00 91 11 4601 1677 (DL) / 1674 (GL) Fax: 00 91 11 4601 1676 E-mail: mtpb.newdelhi@tourism.gov.my Website: www.malaysiajao.com

INDONESIA

Jakarta

c/o Embassy of Malaysia Jalan H.R. Rasuna Said, Kav.x/6 No. 1 - 3, Kuningan Jakarta Selatan 12950 Republic of Indonesia Tel: 00 62 21 522 0765 / 4947 Fax: 00 62 21 522 0766 E-mail: mtpb.jakarta@tourism.gov.my

Medan

c/o Consulate General of Malaysia 43, Jalan Diponegoro, 20152 Medan Sumatera Utara, Republic of Indonesia Tel: 00 62 61 452 3192 Fax: 00 62 61 452 3179 E-mail: mtpb.medan@tourism.gov.my

JAPAN

10th Floor, Cotton Nissay Building 1-8-2 Otsubo-Honmachi, Nishi-ku Osaka 550-0004 Japan Tel: 00 81 66 444 1220 Fax: 00 81 66 444 1380 E-mail: mtpb.osaka@tourism.gov.my Website: www.tourismmalaysia.or.jp

5F Chiyoda Building, 1-6-4 Yurakucho Chiyoda-ku, Tokyo 100-0006, Japan Tel: 00 81 33 501 8691 / 8694 Fax: 00 81 33 501 8692 E-mail: mtpb.tokyo@tourism.gov.my Website: www.tourismmalaysia.or.jp

KAZAKHSTAN

Almaty Embassy of Malaysia Almaty Office Tourism Section

3rd Floor, Venus Business Centre 10, Elebekov Str Medeuskiy District 050000 Almaty, Kazakhstan Tel: 00 7 7273 55 1430 / 1439

Seoul2nd Hansan Bldg., Seosomun-dong 115, Seosomun-Ro, Chung-Gu Seoul 100-813, Republic of Korea Tel: 00 82 2779 4422 / 4251 Fax: 00 82 2779 4254 E-mail: mtpb.seoul@tourism.gov.my

Website: www.mtpb.co.kr

NETHERLANDS

The Hague c/o Embassy of Malaysia Rustenburgweg 2 2517 KE The Hague, Netherlands Visiting Office: Zeestraat 52, 2518 AB The Hague Netherlands

Tel: 0031 70 762 2200 E-mail: mtpb.thehague@tourism.gov.my

NEW ZEALAND

Auckland Level 10, DLA Piper Tower 205-209, Queen Street Auckland 1010, New Zealand Tel: 00 64 9 309 6290

Fax: 00 64 9 309 6292

Website: www.tourismmalaysia.co.nz

PHILIPPINES Manila

Embassy of Malaysia Tourism Office (Tourism Malaysia) 16th Floor, Picadilly Star Building 4th Avenue, Corner 27th Street Bonifacio Global City (BGC) 1634 Taguig City, Philippines Tel: 00 632 846 2697 Fax: 00 632 846 1213 E-mail: mtpb.manila@tourism.gov.my

RUSSIA

Moscow c/o Embassy of Malaysia Mosfilmovskaya Ulitsa, 50 Moscow 115127 Russian Federation Tel: 00 7 495 933 5750 Fax: 00 7 495 933 5749 E-mail: mtpb.moscow@tourism.gov.my

Website::www.turismomalesia.ru

SAUDI ARABIA

Jeddah

c/o Consulate General of Malaysia (Tourism Section) Office 112, 1st Floor, Platini Towe Al Faisaliyah District, King Fahd Road P.O.Box 593, Jeddah 21421 Kingdom of Saudi Arabia Tel: 00 966 12 286 7333 E-mail: mtpb.jeddah@tourism.gov.my

SINGAPORE

#01-01B/C/D, No. 80, Robinson Road Singapore 068898 Tel: 00 69 6532 6321 / 6351 Fax: 00 69 6535 6650 E-mail: mtpb.singapore@tourism.gov.my Website: www.tourism.malaysia.org.sg

TAIWAN Taipei

Suite C, 8th Floor, Hung Tai Centre 170 Tun Hwa North Road, Taipei, Taiwan Tel: 00 88 62 2514 9704 / 9734 Fax: 00 88 62 2514 9973

E-mail: mtpb.taipei@tourism.gov.my Website: www.promotemalaysia.com.tw

THAILAND Bangkok

Unit 1, 3rd Floor, Zuellig House 1-7, Silom Road, Bangrak Bangkok 10500, Thailand Tel: 00 662 636 3381 - 2 Fax: 00 662 636 3384 E-mail: tmbangkok@gmail.com

TURKIYE

Istanbul

Harman Sokak Hamanci Giz Plaza, No.5, Floor:20 34394 Esentepe, Sisli, Istanbul, Turkiye Tel· 00 9 02 12 284 44 31 Fax: 00 9 02 12 284 44 37 E-mail: mtpb.istanbul@tourism.gov.my

UNITED ARAB EMIRATES

Dubai

Lot 3, Ground Floor (facing Zabeel Road) Al Safeena Building, Oud Mehta Near Lamcy Plaza P.O. Box 124096, Dubai, United Arab Emirates Tel: 00 971 4337 7578 / 7579 Fax: 00 971 4335 3318 E-mail: mtpb.dubai@tourism.gov.my

UNITED KINGDOM

London 57, Trafalgar Square, London WC2N 5DU United Kingdom Tel: 00 44 2 079 307 932 Fax: 00 44 2 079 309 015 E-mail: info@tourism-malaysia.co.uk Website: www.malaysiatrulyasia.co.uk

UNITED STATES OF AMERICA

Los Angeles 818 West 7th Street, Suite 970 Los Angeles, CA 90017 United States of America Tel: 00 1 213 689 9702 Fax: 00 1 213 689 1530 E-mail: mtpb.la@tourism.gov.my Website: www.tourismmalaysiausa.com

VIETNAM

Ho Chi Minh City

Unit 1208, 12th Floor, Me Linh Point Tower No. 2 Ngo Duc Ke Street District 1, Ho Chi Minh City, Vietnam Tel: 00 8428 3825 8011 / 8036 Fax: 00 8428 3825 8037 E-mail: mtpb.hochiminh@tourism.gov.mv

MARKETING REPRESENTATIVES

BANGLADESH

Dhaka

d/a Malaysian High Commission in Bangladesh House, No. 19, Road No. 6 Baridhara, Dhaka 1212, Bangladesh Tel: 00 880 2882 7759 / 7760 / 2885 8394 Fax: 00 880 2882 7761 / 3115

CAMBODIA

Phnom Penh

c/o Embassy of Malaysia 220-222, Preah Norodom Boulevard Sangkat Tonle Bassac, Khan Chamkarmorn Phnom Penh, Cambodia Tel: 00 855 2322 1593 Fax: 00 855 2322 1594 E-mail: tourismmalaysia@online.com.kh

CANADA

Vancouver 1806-1111 West Georgia St. Vancouver, British Columbia Canada V6E 4M3 Tel: 00 1 604 689 8899 Fax: 00 1 604 689 8804 E-mail: mtpb.vancouver@tourism.gov.mv Website: www.tourismmalaysia.ca

IRAN Tehran

Malaysia Embassy in Tehran No.25, The 2nd St. Eyvanak Blvd, Phase No.04 Shahrak Gharb, Tehran Tel: 00 98 21 8808 4361 / 00 98 21 8807 2444 Fax: 00 98 21 8808 4361

IRELAND

Level 3A-5A Shelbourne House Shelbourne Road Ballsbridge Dublin 4, Republic of Ireland Tel: 00 353 1 237 6242 / 6243 E-mail: tinfo@ourism-malaysiadublin.com

Vientiane

(c/o Embassy of Malaysia) Nongbone Rd, Phonxai Village Saisettha Dist, Vientiane, Laos Tel: 00 85 6 2141 4205-6 00 85 6 2126 2373 (DL) Fax: 00 85 6 2141 4201 E-mail: mtpb.laos@tourism.gov.my

Published by Tourism, Arts and Culture, Malaysia





ALL RIGHTS RESERVED. No portion of this publication may be reproduced in whole or part without the written permission of the publisher. While every effort has been made to ensure that the information contained herein is correct at the time of publication, Tourism Malaysia shall not be held liable for any errors, omissions or inaccuracies which may occur.

IAB (English) / IH / PR December 2023 (1223)





www.malaysia.travel













f 🖸 y 🕟 d Follow us: Malaysia Truly Asia







